



#### NATIONAL LEVEL 1 SURVEY REPORT

- 13,908 villages in Cambodia were surveyed
- 6,422 villages were suspected to be contaminated by Mine and UXO
- 3,075 areas were suspected Minefield
- 4,544.4 Km<sup>2</sup> of surface area
- 5,186,770 of Cambodian peoples are at risk

# **CMAC MISSION**

Saving Lives and Supporting Development for Cambodia


## CMAC's CORE FUNCTIONS

- Mine Awareness or Mine Risk Education
- Survey, Verification and Marking
- Mine, UXO Clearance
- Training in Mine Action

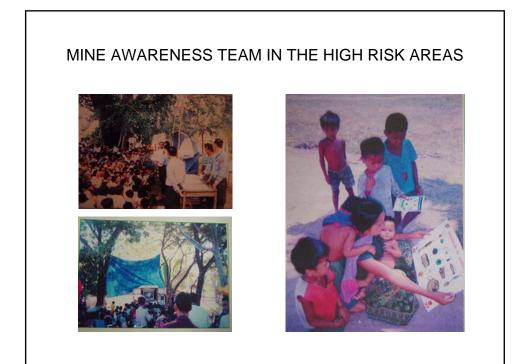
#### MINE RISK EDUCATION

- Mass media by Television and Radio
- Mine Awareness Team
- Community Based Mine Risk Reduction
- Billboard

#### MASS MEDIA CAMPAIGN



A Scene from an Educational TV spot on Mine Awareness Education

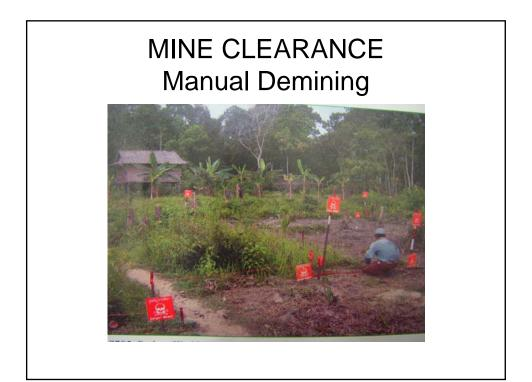






# BILLBOARD EDUCATION IN THE HIGH RISK AREAS











### Progress Made by Cambodian Mine Action Centre

1992 to 31 December 2003 CMAC found and destroyed :

- 193,049 anti-personnel mines
- 3,765 an-tank mines
- 783,549 UXOs
- Cleared 112,104,775 square meters

